### Irrigation District Database Analysis<sup>1</sup>

A report prepared for

Cameron County Irrigation District No. 2

November 22, 2002

by

David Flahive and Guy Fipps<sup>2</sup>, P.E.

<sup>&</sup>lt;sup>1</sup>A portion of this study was funded by Texas Cooperative Extension through the Rio Grande Basin Initiative administered by the Texas Water Resources Institute of the Texas A&M University System with funds provided through a grant from Cooperative State Research, Education, and Extension Service, U.S. Department of Agriculture, under Agreement No. 2001-001-45049-01149.

<sup>&</sup>lt;sup>2</sup> System Analyst, and Professor and Extension Agricultural Engineer, respectively, Biological and Agricultural Engineering Department, Texas A&M University, College Station, Texas 77843-2117.

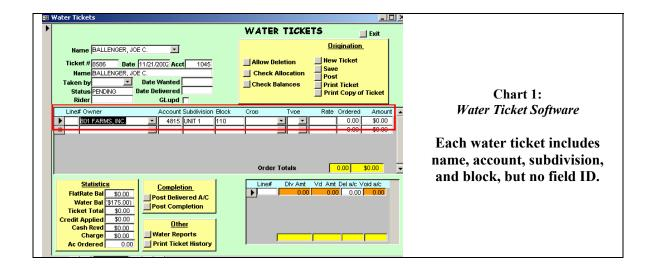
### Irrigation District Database Analysis Cameron County Irrigation District No. 2

### **Problem**

The district's existing database and water ordering process have no method to relate irrigation water orders to individual fields.

#### Causes

Water orders are placed by name, account number and block number. When using the "Water Ticket" data entry form (see Chart 1), once a water account is selected, a list of available blocks and subdivisions are shown for that account. With this information, the canal rider can deliver the water to the correct canal and block



However, a block may have more than one field. Thus it is impossible to relate the water order to an individual field. Chart 2 and 3 illustrate this in more detail. Chart 2 shows the *Water Ticket Database Table*. There is no column for the field identification.

Chart 3 shows the *Property Database Table*. Highlighted is account 1045 which has two fields in block 122. The PID (field ID) in this table does not appear in the *Water Ticket Database Table*; thus there is no way to tie the water order to an individual field.

This same problem is also illustrated in Charts 4 and 5 which show blocks with more than one field. Charts 6 and 7 illustrate how when water is only related to an account number, it is impossible to know which field is receiving the water.

TICKETNO	LINENO	OWNER	ACCT	SUBDIV	BLOCK	CROP	TYPE
762	5.00	JAMES, BESSI	10225	SBICO	254	S/Cane	G
762	6.00	JAMES, BESSI	10225	SBICO	263	S/Cane	G
763	1.00	DAVIS, RAYMO	4131	UNIT 1	114-121	Citrus	G
764	1.00	ELKINS, TED	4960	SBL&WCO	186	Pond	G
765	1.00	BUCHANAN, BI	2109	E SANTO	153,157	S/Cane	G
766	1.00	GARCIA, DAVID	6287	SBL&WCO	83	Pasture	G
767	1.00	THOMPSON, W	20910	SBL&WCO	43	Pasture	G
768	1.00	CORTEZ, JUAN	3680	SBICO	307	Pasture	G
769			7580	SBL&WCO	15	Pasture	G
769	2.00	GONZALES, EL	7580	HOOD	HOOD TR	Pasture	G
770	1.00	ATHINGON, DA	960	COLONO	222	Pasture	G
771	1.00	SCOGGINS, BII	19345	SBL&WCO	71	Pasture	G
771		SCOGGINS, BII		A.BRYAN	1	Pasture	G
112	1.00	ARIZMENDI, PO	820	SBILCO	85-96	Okra	G
773	1.00	GUERRA, ALFF	8429	LANDRUM	7	Pasture	G
774	1.00	GONZALES, RA	7928	SBL&WCO	202	Pasture	G
775	1.00	VEGA, TED	21807	E SANTO	156	Pasture	G
776	1.00	GARCIA, EDUA	6295	SBICO	56	Pasture	G
777	1.00	ORTEGA, ANDI	15217	SBICO	309	Pasture	G
778	1.00	FOX, N. L.	5050	SBL&WCO	6	Pasture	G
779	1.00	GUERRA, ALFF	8429	LANDRUM	7	Pasture	G
780	1.00	ATKINSON, RIC	973	SBL&WCO	246	Pasture	G
780	2.00	VALADEZ, MAS	21480	SBL&WCO	246	Pasture	G
781	1.00	MCCAIN, JOE	13210	SBL&WCO	44	S/Cane	G
782	1.00	HERNANDEZ, L	9499	SBL&WCO	207	Pasture	G
783	1.00	LA BELLE, LINY	11170	A.BRYAN	1	Pasture	G
784	1.00	LONG, MARCE	11740	SBL&WCO	105	S/Cane	G
784	2.00	BROWN, TURN	2070	SBL&WCO	163	S/Cane	G
784	3.00	TURNER, BROV	21350	SBL&WCO	164	S/Cane	G
785	1.00	801 FARMS, IN	4815	UNIT 1	95	S/Cane	G

## Chart 2: Water Ticket Database Table

Using the ticket number we can find the account number and block to which the water was delivered. We cannot determine which field was irrigated from the database due to the lack of a field ID.

ACCT	SUBDIV	BLOCK	LOT	GROSS	OUTAGE	NET	DATE	PI
1000	SBICO	96	S 1/2	20	0.97	19.03		1000-1
1010	SBICO	220	S 1/2	20	3.62	16.38		1010-1
1027	SBSCO	129		10	0	10		1027-1
1028	SBSCO	2	PART	1.84	0	1.84		1028-1
1030	SBL&WCO	26	S1/2N1/2SW1/4	10	0.15	9.85		1030-1
1040	SBL&WCO	15	PARTS	19.91	2.71	17.2	8/9/1993	1040-1
1045	SBICO	119	N PT	4.08	0	4.08		1045-1
1045	SBICO	121	ALL	36.58	4.51	32.07		1045-2
1045	SBICO	122	S PT	28.24	7.26	20.98		1045-3
1045	SBICO	122	PT	9.81	1.03	8.78		1045-0
1045	SBICO	123	PT	4.81	2.26	2.55		1045-0
1045	SBICO	140	PT	6.86	2.26	4.6		1045-0
1045	SBICO	141	PT	13.07	5.23	7.84		1045-0
1045	SBL&WCO	14	PT NW CORNER	5.73	1.48	4.25		1045-0
1070	SBL&WCO	148	SPT	62.77	1.08	61.69		1070-1
1070	SBL&WCO	149	E1/2	75.74	9.7	66.04		1070-2
1080	SBL&WCO	209/215	TRACT D	2.5	0	2.5		1080-2
1081	SBL&WCO	209	PARTS 3&4	4.5	0.41	4.09		1081-0
1085	LANDRUM	4	3 M DELA FUENTE	1.42	0.03	1.39		1085-1
1097	SBICO	136	PART	10	0.25	9.75	9/22/1994	1097-1
1105	SBL&WCO	34	W 1/2 NE 1/4	20	2.74	17.26		1105-1
1110	SBL&WCO	65	PT S PT	3.62	0.4	3.22		1110-2
1112	SBL&WCO	65	PTSPT	1.38	0	1.38		1112-1
1115	SBICO	DAE	ALL	AD.	4.44	35.56		1115 1

# Chart 3: Property Database Table

Here we see the property table of the database. A field ID (PID) has been implemented here; however it is not fully useful. There is no way to cross reference the field ID to the water ticket, because one account can own several fields in the same block.



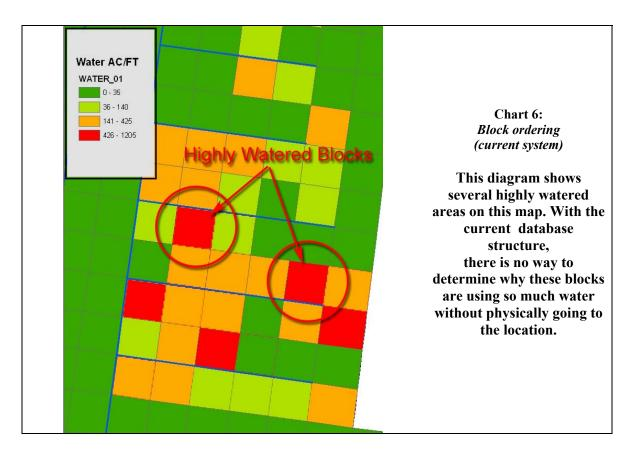
Chart 4:
Block ordering
(current system)

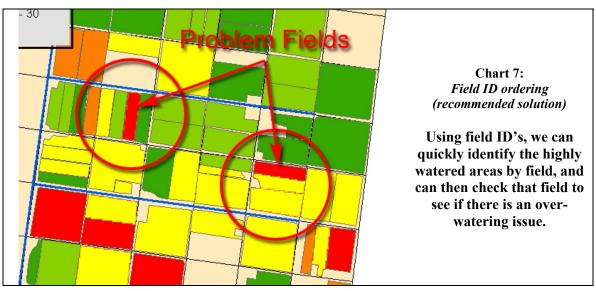
Water is delivered to the correct block, but which field receives the water? In this case there are four fields located in this single forty acre block.



Chart 5: Field ID ordering (proposed solution)

Water is delivered to the correct field ID. There is no question as to where the water went.





Ordering water with the Field ID simplifies the identification of problem areas; thus, problems can be pin pointed rather than generalized. Water can be ordered directly by field ID or ordered by field map, once an accurate map has been created using GIS.



### Recommendations

Accounting methods should be changed to identify individual fields receiving water. Water orders should be placed by field ID making it easier to monitor water usage.

What is required to move to a field ID system? Complete a map of water account boundaries [i.e., fields]. Develop a field ID system to link individual fields to water accounts. Note: the district has already begun work on both.

A disadvantage of implementing the field ID ordering system is that it does not allow for backwards compatibility. The district's historic records will not be useable by the new system. It is recommended that the district implement the new system on the turn of the fiscal year, due to the compatibility issues.

### **Future Considerations**

Implementing the field ID ordering and accounting system and completion of the GIS of the district (see Chart 8 above) will give the district additional capabilities. For example, rowers could order water by simply clicking on the correct field either on a computer at the district office or on the internet.

We are currently developing a prototype GIS/accounting system for use in irrigation districts. Once completed, we will demonstrate its capabilities and provide training to district personnel on its use.